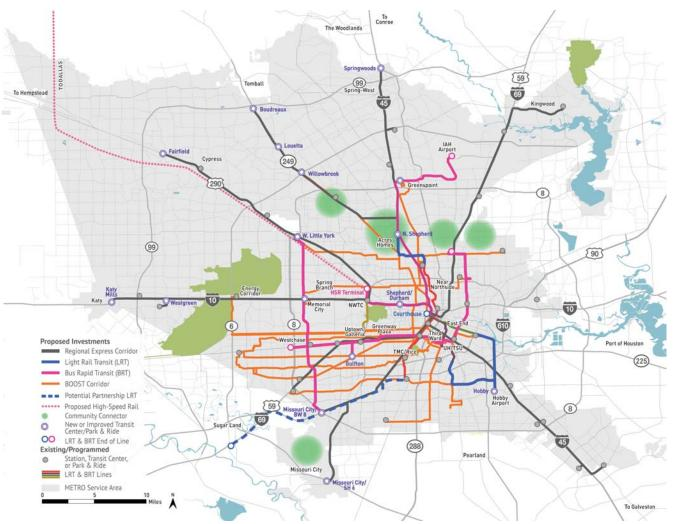


Moving Forward Plan



SERVING MORE PEOPLE, MORE PLACES



 Almost 250% more people within walking distance will have access to the Light Rail Transit (LRT) and Bus Rapid Transit (BRT) networks.



- The IAH Airport BRT provides direct access between Downtown, Greenspoint, and IAH Airport delivering faster and more convenient trips.
- Extension of the existing Green and Purple light rail lines provides direct connections to Hobby Airport.



- Inner Katy BRT Line provides a rapid transit connection between Uptown and Downtown with fast connections to the proposed High-Speed Rail Terminal.
- The University Corridor BRT Line provides a rapid and vital east-west connection between multiple activity centers.



- The plan more than doubles ridership compared to current year.
- The METRO system will provide 632,000 daily passenger trips in 2040.

FASTER, MORE RELIABLE, AND MORE OFTEN



- Improvements in all major freeway/HOV corridors create new options for commuters to avoid traffic and enjoy faster trips.
- The Inner Katy BRT Line's dedicated bus lanes benefit all commuters in the IH 10 West and US 290 corridors.



- · New investments significantly improve transit travel times.
- Increased service on more routes improves reliability.



METRONext will eliminate 134,000 more auto trips daily.

BETTER ACCESS & CUSTOMER EXPERIENCE



• Universal accessibility, bus stop improvements, and first/last mile connections make it easier to connect with transit.



 More than 280% low-income households within walking distance will have access to the LRT/BRT network.



 New Community Connectors efficiently increase transit access in lowerdensity areas.



 25% increase in bus service, new routes, and improved amenities will improve reliability and access to transit.





Moving Forward Plan

LRT LINES

TO (8)

 APPROXIMATELY 20 MILES OF LRT EXTENSIONS

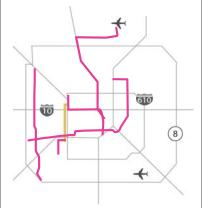
FOUR NEW EXTENSIONS + ONE PARTNERSHIP PROJECT

The current Light Rail Transit (LRT) system will be expanded to serve more people and places. The Red Line will extend northwest to a new multimodal center at the North Shepherd Park & Ride with connections to BRT, Regional Express Network, and local routes. The Green and Purple lines will extend to Hobby Airport to the southeast, while to the northwest, the lines will be extended to provide direct access to the Central Municipal Courts Building. LRT projects include:

- Red Line Extension to N. Shepherd Park & Ride
- Green Line Extension to Hobby Airport
- Purple Line Extension to Hobby Airport
- Green/Purple Line Extension Theater District to Courthouse
- Potential Red Line Extension Fannin South Transit Center to Missouri City and Sugar Land (Phase 1 project development only; further project development requires a

COST: \$2.45 BILLION*

BRT LINES





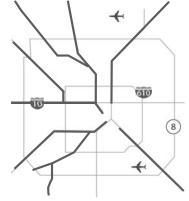
The Bus Rapid Transit (BRT) network will provide station-to-station service similar to LRT, but has the flexibility to accommodate multiple routes. The BRT network will provide convenient, direct, rapid service between Downtown, Uptown, Northwest Transit Center and the proposed High-Speed Rail terminal. Another BRT line will provide a direct link between Downtown and IAH Airport. The exclusive lanes could be used for autonomous vehicle transit in the future.

- IH 45 North BRT Line Downtown to Bush Airport
- University Corridor BRT Line Westchase Park & Ride to Tidwell Transit Center
- Gessner Corridor BRT West Little York Park & Ride to Missouri City/BW 8 Park & Ride
- Uptown BRT Extension Uptown Transit Center to Gulfton Transit

COST: \$3.15 BILLION*

• IH 10 West BRT - Downtown to High Speed Rail Terminal

REGIONAL EXPRESS





- **APPROXIMATELY 110** MILES OF NEW AND **IMPROVED HOV**
- REVERSE COMMUTE OPTIONS

The Regional Express Network will provide fast travel between iob centers, and other major destinations, throughout the day. seven days a week. It will use expanded two-way HOV/HOT lanes with improved ramp access to existing and new transit centers and Park & Ride lots. The commuter buses will also use improved bus lanes in Downtown and the Texas Medical Center, and provide connections to the LRT and BRT networks. Regional Express projects include:

- US 90A Commuter Bus on Two-Way HOV Texas Medical Center (TMC) To Missouri City (BW 8, SH 6)
- IH 10 West Commuter Bus on Two-Way HOV Westgreen Blvd. To Katy Mills
- SH 249 Corridor and Transit Facilities to Boudreaux
- IH 45 North Commuter Bus on Two-Way HOV BW 8 To Springwoods

COST: \$1.37 BILLION*

· Off-Peak Direction Diamond Lane Projects

SIGNATURE AND BOOST

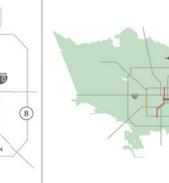




 15 ROUTES (INCLUDING SIGNATURE BUS SERVICE)

The BOOST network includes 14 of METRO's high-ridership, frequent bus routes where speed, reliability and access improvements can significantly enhance the customer experience and increase ridership. Improvements include bus stop relocation, new shelters and accessibility upgrades, transit signal priority, bus-only lanes, and enhanced passenger information. The Westheimer Corridor Signature Bus Service will also include infrastructure and service improvements to provide fast and convenient travel between Downtown, Greenway, Uptown, Westchase and West Oaks (at SH 6). The Signature Service will use a new two-way High-Occupancy Vehicle (HOV) facility on IH 69/US 59 South between Midtown

SERVICE ENHANCEMENTS





16 New or Improved Park & Rides, Transit Centers, and Freeway Stations



New Community Connectors in lowdensity areas with high transit needs



Local Bus Service and Bus Stop Enhancements Bus Operating Facility



Downtown, Midtown, and Texas Medical Center Transit Improvements



Park & Ride Service Enhancements First/Last Mile and Universal Accessibility



